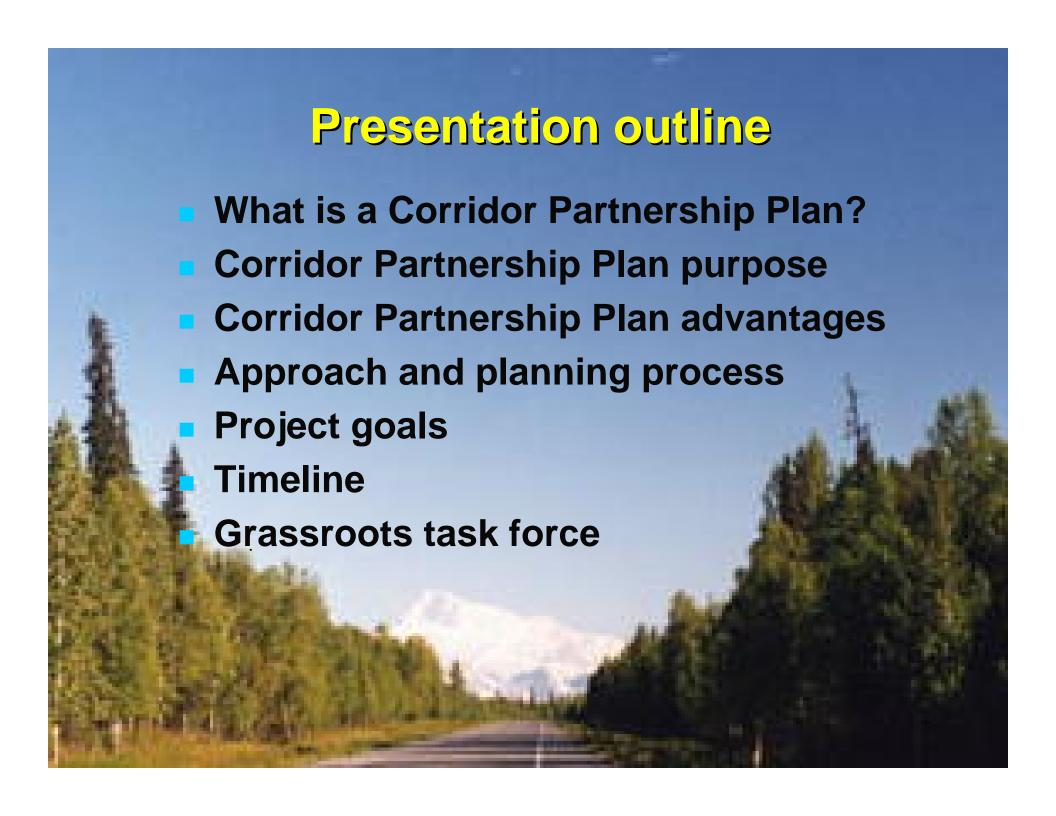
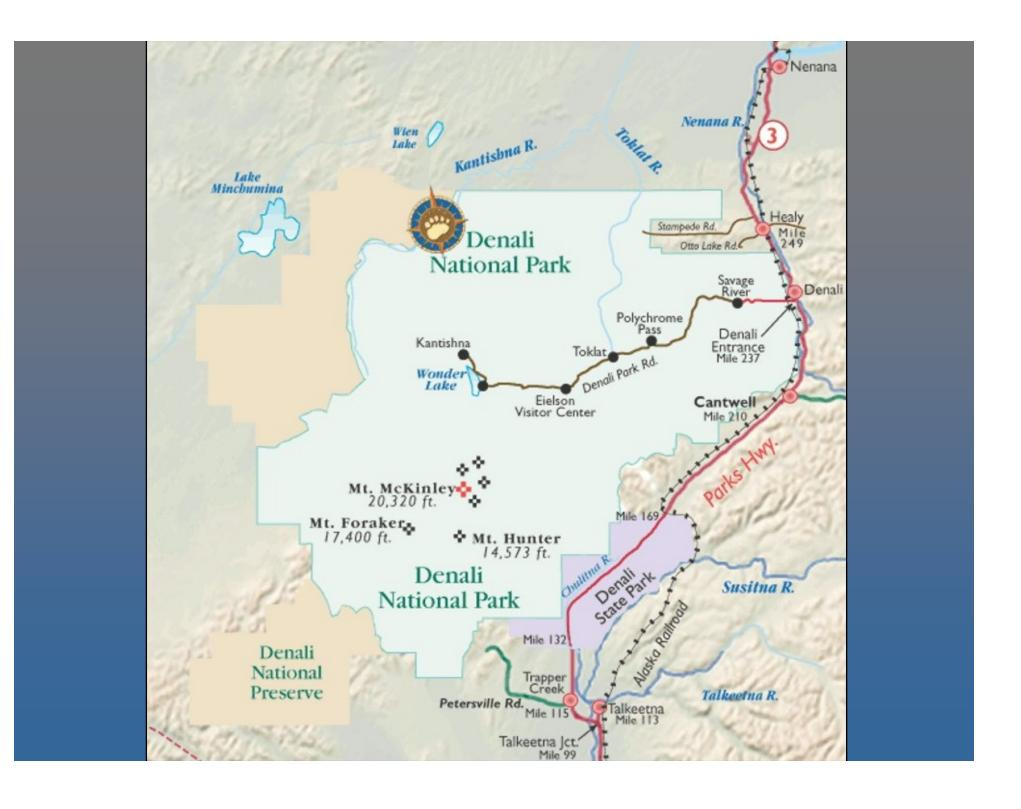



The Parks Highway Corridor Partnership Plan






What is a Corridor Partnership Plan?

- A document that:
 - Promotes *recognition*,
 NOT regulation
 - Makesrecommendations,NOT policies
 - Identifiesopportunities
 - Expression of local desires



Corridor Partnership Plan Purpose



- To identify and assess key resources
 - Scenic
 - Historic
 - Cultural
 - Natural
 - Recreational
 - Archaeological
- Identify way to enhance, promote, and protect these resources


Corridor Partnership Plan Advantages

- Funding opportunities
 - Need to be in the plan
 - Safety improvements, waysides, marketing
- Recognition of byway resources/businesses
 - Brochures, website
- National Scenic Byway or All-American Road designation
 - National and international marketing, additional funding









Parks Highway Corridor Partnership Plan Approach

- Driving process =community involvement
 - Grassroots task force composed of highway stakeholders





Project Goals

- Establish a grassroots task force
- Identify resources and values & methods to promote, enhance, and protect them
- Prepare and distribute plan
- Support implementation of plan suggestions
- Support state designation for other segments



Project Timeline



Year	2007											2008					
Month	F	M	A	M	J	J	A	S	O	N	D	J	F	M	A	M	J
Information sharing																	
Information gathering																	
First draft																	
1 st draft review																	
2 nd draft and review																	
Printing and distribution																	

Grassroots Task Force

- Role = provide guidance on the plan
 - Identify stakeholders
 - Provide input on plan goals and objectives
 - Prioritize Byway needs
- Time commitment
 - Periodic meetings





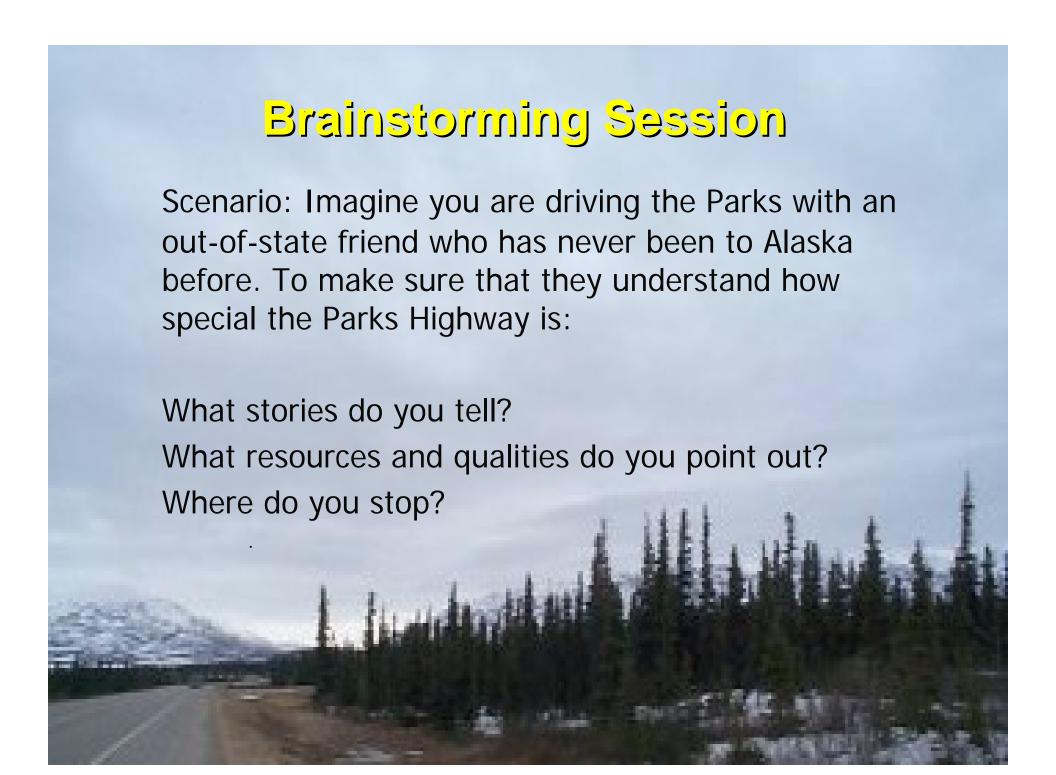


Brainstorming Session

Purpose:

- Generate ideas and clarify why the Parks is important to the highway community
- Identify values of the Parks Highway
- Identify ways to promote, enhance, and protect these values







Scenario: Envision yourself driving the Parks Highway in 2015.

What would you like the experience to be like? What kinds of additional opportunities could exist along the highway for both residents and visitors?



